

## LEGEND

LOCATION OF STUDY AREA

## REFERENCE

- DRAWING BASED ON
  Government of Canada
  1983 Topographic Map Sheet 30 L/13: Dunnville (Edition 6).
  Centre for Topographic Information, Natural Resources
  Canada, Ottawa.
  1996 Topographic Map Sheet 40 I/16: Simcoe (Edition 7).
  Centre for Topographic Information, Natural Resources
  Canada, Ottawa.

# NOTES

THIS DRAWING IS SCHEMATIC ONLY AND IS TO BE READ IN CONJUNCTION WITH ACCOMPANYING TEXT.

ALL LOCATIONS ARE APPROXIMATE.

STAGE 1 ARCHAEOLOGICAL ASSESSMENT SUMMERHAVEN WIND ENERGY CENTRE HALDIMAND COUNTY, ONTARIO

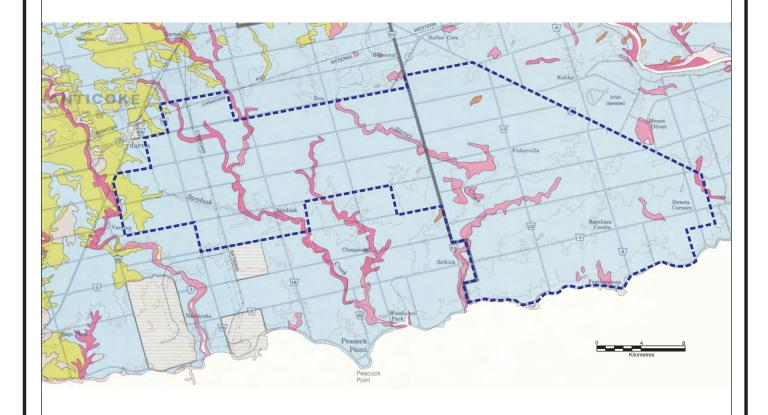
# **LOCATION OF STUDY AREA**

4	PRO
Colder	CA
Accordates	CHE
ASSOCIALES	

ROJECT I	No.	10-1151-0035	FILE No.
			SCALE
CADD	AL	AUG 9/10	
CHECK			FIG

**IGURE 1** 





#### **LEGEND**

LIMITS OF STUDY AREA

SILTY CLAY SOILS **ALLUVIAL DEPOSITS** 

SHALLOW SOILS

CLAY SOILS

## REFERENCE

#### DRAWING BASED ON

Presant, E.W. and C.J. Acton
1984 The Soils of the Regional Municipality of Haldimand-Norfolk. Report No. 57 of the Ontario Institute of Pedology. Land Resource Research Institute Contribution No. 84-13. 2 vols. Land Resource Research Institute, Research Branch, Agriculture Canada, Guelph.

#### **NOTES**

THIS DRAWING IS SCHEMATIC ONLY AND IS TO BE READ IN CONJUNCTION WITH ACCOMPANYING TEXT.

ALL LOCATIONS ARE APPROXIMATE.

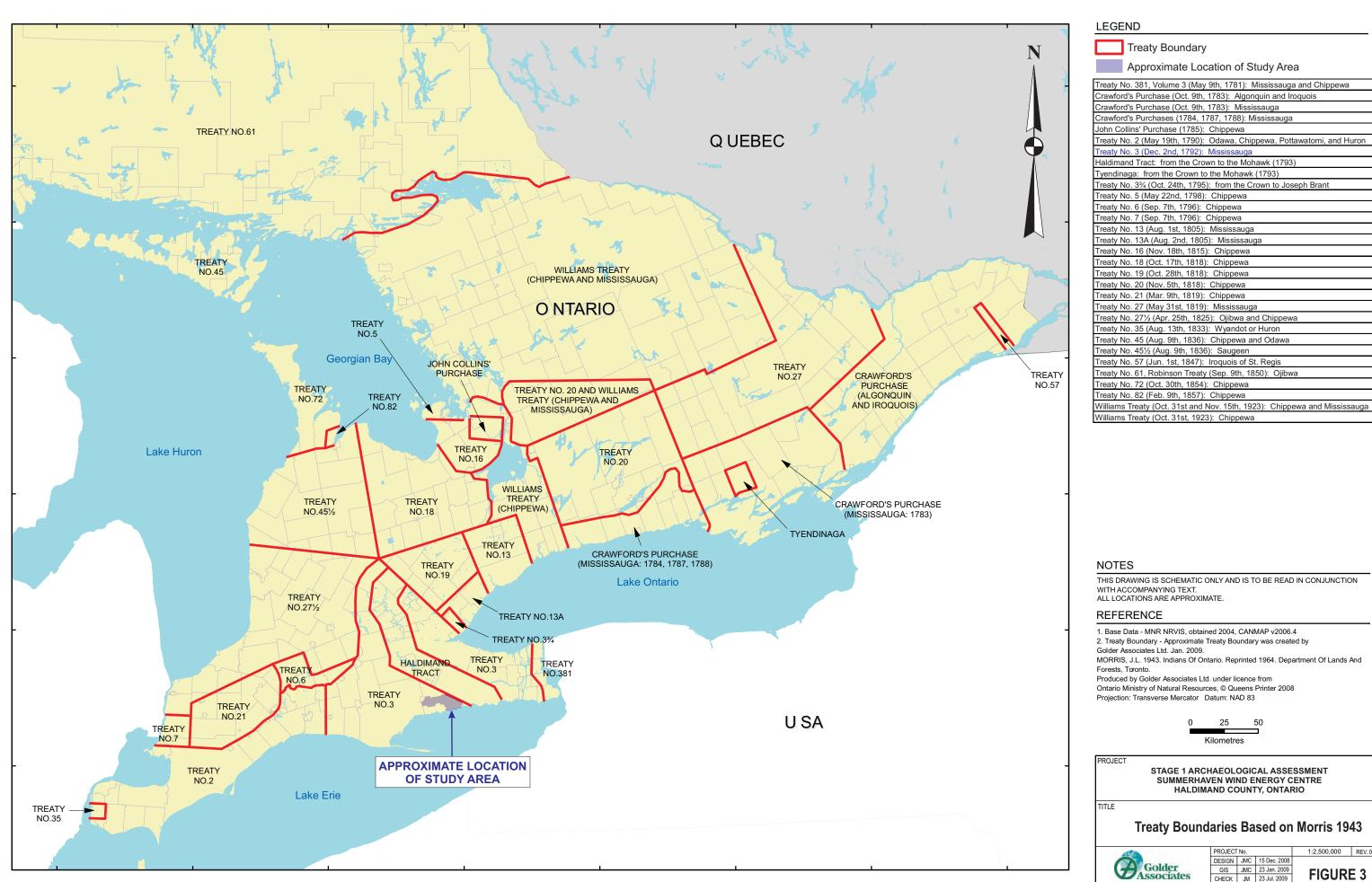
PROJECT

STAGE 1 ARCHAEOLOGICAL ASSESSMENT SUMMERHAVEN WIND ENERGY CENTRE HALDIMAND COUNTY, ONTARIO

TITLE

#### SOILS OF THE STUDY AREA

٦	PROJECT	No.	10-1151-0035	FILE No.	1011510035-41000-R01002
ı				SCALE	AS SHOWN REV.
ı	CADD	AL	AUG 6/10		
ı	CHECK			l F	IGURE 2



#### **LEGEND**

Treaty Boundary



Approximate Location of Study Area

Treaty No. 381, Volume 3 (May 9th, 1781): Mississauga and Chippewa Crawford's Purchase (Oct. 9th, 1783): Algonquin and Iroquois Crawford's Purchase (Oct. 9th, 1783): Mississauga Crawford's Purchases (1784, 1787, 1788): Mississauga John Collins' Purchase (1785): Chippewa Treaty No. 2 (May 19th, 1790): Odawa, Chippewa, Pottawatomi, and Huron Freaty No. 3 (Dec. 2nd. 1792): Mississauga Haldimand Tract: from the Crown to the Mohawk (1793) Tyendinaga: from the Crown to the Mohawk (1793) Freaty No. 33/4 (Oct. 24th, 1795): from the Crown to Joseph Brant Treaty No. 5 (May 22nd, 1798): Chippewa Treaty No. 6 (Sep. 7th, 1796): Chippewa Freaty No. 7 (Sep. 7th, 1796): Chippewa Freaty No. 13 (Aug. 1st, 1805): Mississauga Treaty No. 13A (Aug. 2nd, 1805): Mississauga Treaty No. 16 (Nov. 18th, 1815): Chippewa Treaty No. 18 (Oct. 17th, 1818): Chippewa Freaty No. 19 (Oct. 28th, 1818): Chippewa Treaty No. 20 (Nov. 5th, 1818): Chippewa Treaty No. 21 (Mar. 9th, 1819): Chippewa Treaty No. 27 (May 31st, 1819): Mississauga reaty No. 271/2 (Apr. 25th, 1825): Ojibwa and Chippewa Treaty No. 35 (Aug. 13th, 1833): Wyandot or Huron Treaty No. 45 (Aug. 9th, 1836): Chippewa and Odawa

#### **NOTES**

THIS DRAWING IS SCHEMATIC ONLY AND IS TO BE READ IN CONJUNCTION WITH ACCOMPANYING TEXT.
ALL LOCATIONS ARE APPROXIMATE.

#### REFERENCE

- 1. Base Data MNR NRVIS, obtained 2004, CANMAP v2006.4
- 2. Treaty Boundary Approximate Treaty Boundary was created by Golder Associates Ltd. Jan. 2009.

MORRIS, J.L. 1943. Indians Of Ontario. Reprinted 1964. Department Of Lands And

Produced by Golder Associates Ltd. under licence from Ontario Ministry of Natural Resources, © Queens Printer 2008

Projection: Transverse Mercator Datum: NAD 83



**PROJECT** 

STAGE 1 ARCHAEOLOGICAL ASSESSMENT SUMMERHAVEN WIND ENERGY CENTRE HALDIMAND COUNTY, ONTARIO


TITLE

**Treaty Boundaries Based on Morris 1943** 



DJECT	No.		1:2,500,000	REV. 0.0
SIGN	JMC	15 Dec. 2008		
SIS	JMC	23 Jan. 2009	FICURE	= 2
ECK	JM	23 Jul. 2009	FIGURE	<b>-</b> 3





DRAWING BASED ON

Walsh, Thomas
n.d. Walpole Township. Map 20. On file with the Ministry of
Natural Resources. Crown Land Survey Records Office, Peterborough, Ontario.

#### **NOTES**

THIS DRAWING IS SCHEMATIC ONLY AND IS TO BE READ IN CONJUNCTION WITH ACCOMPANYING TEXT.

ALL LOCATIONS ARE APPROXIMATE.

PROJECT

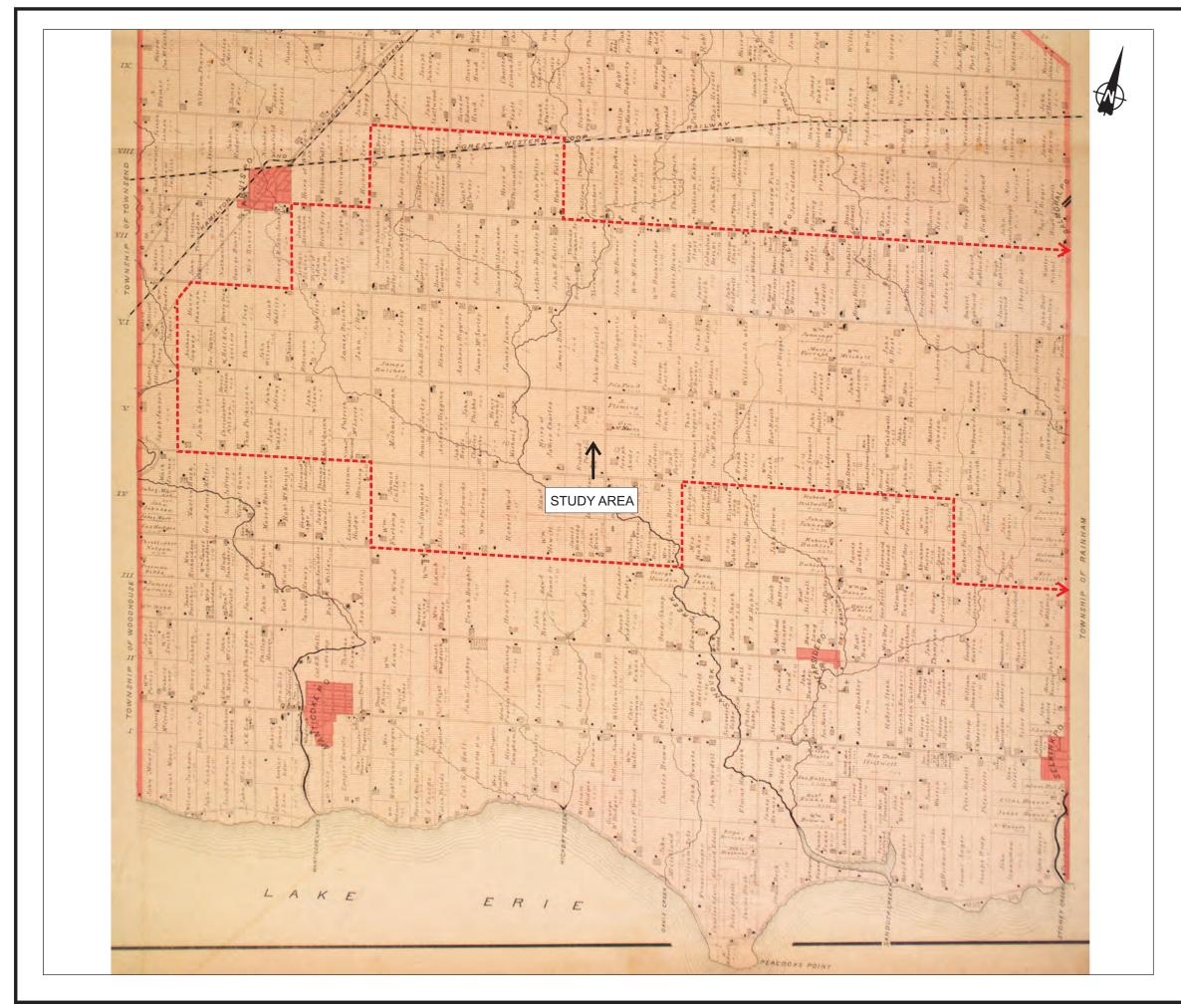
STAGE 1 ARCHAEOLOGICAL ASSESSMENT SUMMERHAVEN WIND ENERGY CENTRE HALDIMAND COUNTY, ONTARIO

# A PORTION OF THE EARLY SURVEY MAP OF WALPOLE TOWNSHIP



PROJECT No.		10-1151-0035	FILE No.	1011510035-41000-R01004
			SCALE	NOT TO SCALE REV.
CADD	AL	AUG 9/10		
OUEOK				TOUDE 4

FIGURE 4



DRAWING BASED ON
Page, H.R. and Company
1877/9 Illustrated Historical Atlas of Haldimand and Norfolk
County. 1997 reprint. Edited by Edward Phelps.
Wilson's Publishing Company, Peterborough.

# NOTES

THIS DRAWING IS SCHEMATIC ONLY AND IS TO BE READ IN CONJUNCTION WITH ACCOMPANYING TEXT.

ALL LOCATIONS ARE APPROXIMATE.

PROJECT

STAGE 1 ARCHAEOLOGICAL ASSESSMENT SUMMERHAVEN WIND ENERGY CENTRE HALDIMAND COUNTY, ONTARIO

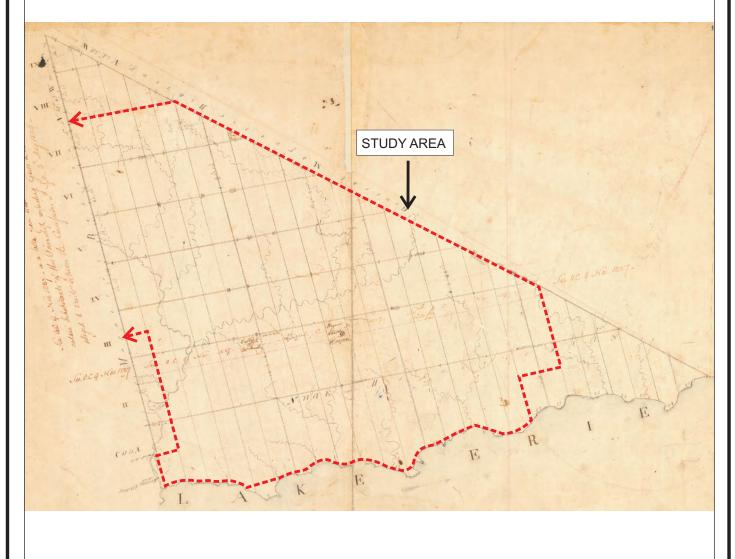
TITLE

A PORTION OF THE 1879
MAP OF WALPOLE TOWNSHIP



ROJECT	No.	10-1151-0035	FILE No.	1011510035-41000	-R010
			SCALE	NOT TO SCALE REV.	
CADD	AL	AUG 6/10			
CHECK				IGURE 5	





DRAWING BASED ON

Smith, Samuel

1829 A Map of Rainham. Map B6. On file with the Ministry of Natural Resources Crown Land Survey Records Office, Peterborough, Ontario.

## **NOTES**

THIS DRAWING IS SCHEMATIC ONLY AND IS TO BE READ IN CONJUNCTION WITH ACCOMPANYING TEXT.

ALL LOCATIONS ARE APPROXIMATE.

PROJECT

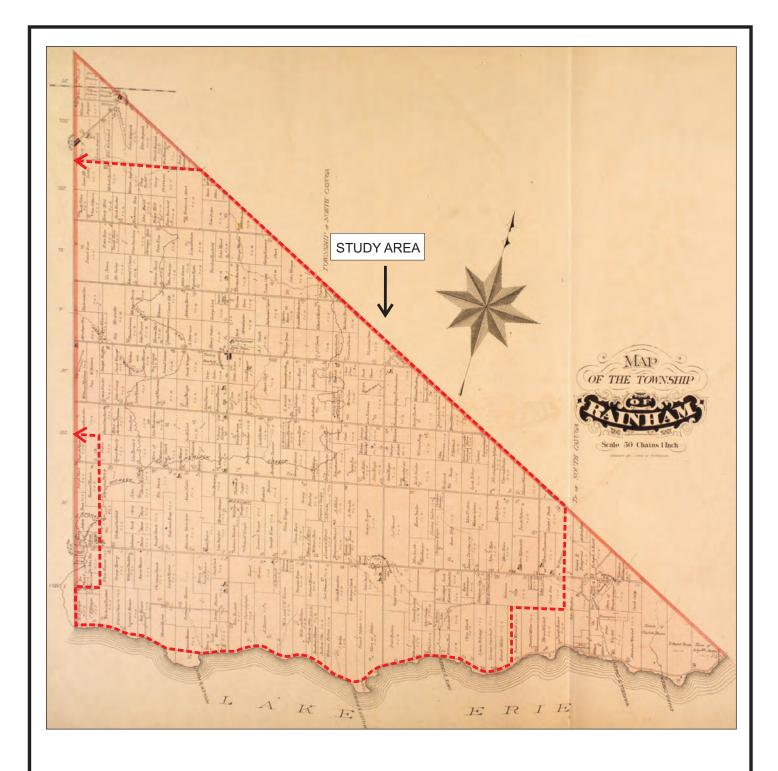
STAGE 1 ARCHAEOLOGICAL ASSESSMENT SUMMERHAVEN WIND ENERGY CENTRE HALDIMAND COUNTY, ONTARIO

TITLE

# A PORTION OF THE 1829 MAP OF RAINHAM TOWNSHIP



PROJECT I	No.	10-1151-0035	FILE No.	1011510035-41000-R01006
			SCALE	NOT TO SCALE REV.
CADD	AL	AUG 10/10		
CHECK			l F	FIGURE 6
CHECK			l F	FIGURE 6



DRAWING BASED ON
Page, H.R. and Company
1877/9 Illustrated Historical Atlas of Haldimand and Norfolk
County. 1997 reprint. Edited by Edward Phelps.
Wilson's Publishing Company, Peterborough.

## **NOTES**

THIS DRAWING IS SCHEMATIC ONLY AND IS TO BE READ IN CONJUNCTION WITH ACCOMPANYING TEXT.

ALL LOCATIONS ARE APPROXIMATE.

PROJECT

STAGE 1 ARCHAEOLOGICAL ASSESSMENT SUMMERHAVEN WIND ENERGY CENTRE HALDIMAND COUNTY, ONTARIO

TITLE

# A PORTION OF THE 1879 MAP OF RAINHAM TOWNSHIP



PROJECT No. 10-1151-0035		FILE No.	1011510035-41000-R01007	
			SCALE	NOT TO SCALE REV.
CADD	AL	AUG 6/10		
CHECK			F	FIGURE 7